

Montpelier, VT

DEC Stormwater Infrastructure Mapping Project

This map shows the connectedness of the stormwater infrastructure and was compiled from various sources including Town plans, WWMD plans, Stormwater permit plans, municipal member knowledge, field data, and a mapping grade GPS.

This map is for illustrative purposes only. The accuracy of the data layers shown on this map are limited by the accuracy of the source materials and field data collection. No warranty as to the accuracy or the usefulness of the data is expressed or implied. It is meant to be used as a planning level tool only.

Legend

Storm line

Stormwater Line

- – Roof drain ►►►► Storm line (old Sanitary line) ■■■■■ Infiltration pipe
- Tunnel (storm)
- ►►►► Combined sewer
 - Sanitary line
- ► Swale
- Footing drain
- ----- Under drain
- ---- French drain
- ----- Trench drain
- See Emergency spillway
- ----- Stream
- Overland flow

Stormwater Points

- Catchbasin
- Dry Well
- Drop Inlet
- Grate/Curb Inlet \boxtimes
- Yard drain
- CB tied to sanitary sewer
- Junction Box
- Stormwater Manhole
- Outfall Ì
- Pipe Cross (not connected)

Proposed Storm Point and Line Features

- Proposed Catchbasin
- Proposed Dry well
- Proposed Drop inlet
- Proposed Yard drain
- Proposed Stormwater manhole
- Proposed Pond outlet structure
- Proposed Outfall
- Proposed Culvert inlet
- Proposed Culvert outlet

 Culvert outlet Pond outlet structure

• Culvert inlet

- Treatment feature
- Retrofit
- Unknown Point
- Information Point

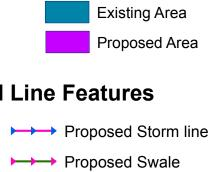
Stormwater Areas

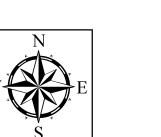
- Miles 0.075 0.15

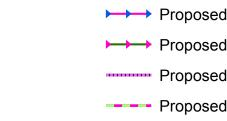


Creator: David Ainley, Jim Pease DEC - WMD - Ecosystem Restoration Program Print Date: 8/12/2015 Data Sources: VTRANS Roads Data, VT Hydrography Data Set, DEC Stormwater Database Imagery Source: VCGI Best Available









- ---- Proposed French drain Proposed Emergency spillway
- →→ Proposed Storm line →→ Proposed Swale ----- Proposed Footing drain ---- Proposed Roof drain ----- Proposed Under drain Infiltration pipe